

101 Harper Street

Anna, TX

75409

25.175 Acres

Information provided is deemed reliable but is not guaranteed or in any way warranted by the Owners or RES-Real Estate Services. Information is subject to corrections, errors, omissions, prior sale or withdrawal without further notice.

Charles McKissick

(972) 562-9090 cmckissick@resmckinney.com



www.resmckinney.com 972-562-9090

McKissick & Associates

PRICE: \$12,000,000.00 (\$10.92 sq/ft)

<u>PROPERTY DESCRIPTION:</u> 25.175 acres centrally located in the City of Anna's downtown district. Property is zoned C-1 Restricted Commercial and SF-1 Single Family-One Residential District. Property is located one block west of new City Hall and town center. Due to location City may consider SFR (12 units/acre)

LOCATION: 101 Harper St., Anna, TX 75409

SIZE: 25.175 acres (combination of three tracts)

UTILITES: All city utilities.

<u>CITY INFORMATION:</u> The City of Anna, Texas is located on US 75, State Highway 5, and State Highway 121, about 40 miles north of Dallas, and is one of the fastest growing cities in the Dallas/Ft. Worth Metroplex. Anna has approximately 18,000 residents in the city limits. As of the 2020 census, there were 16,935 people and 4,450 households residing in the city.

*Property Owner is a licensed Real Estate Agent in the state of Texas. His license is currently with RES-Real Estate Services, LLC.

101 Harper Street Anna, TX 75409

Property Information





101 Harper Street

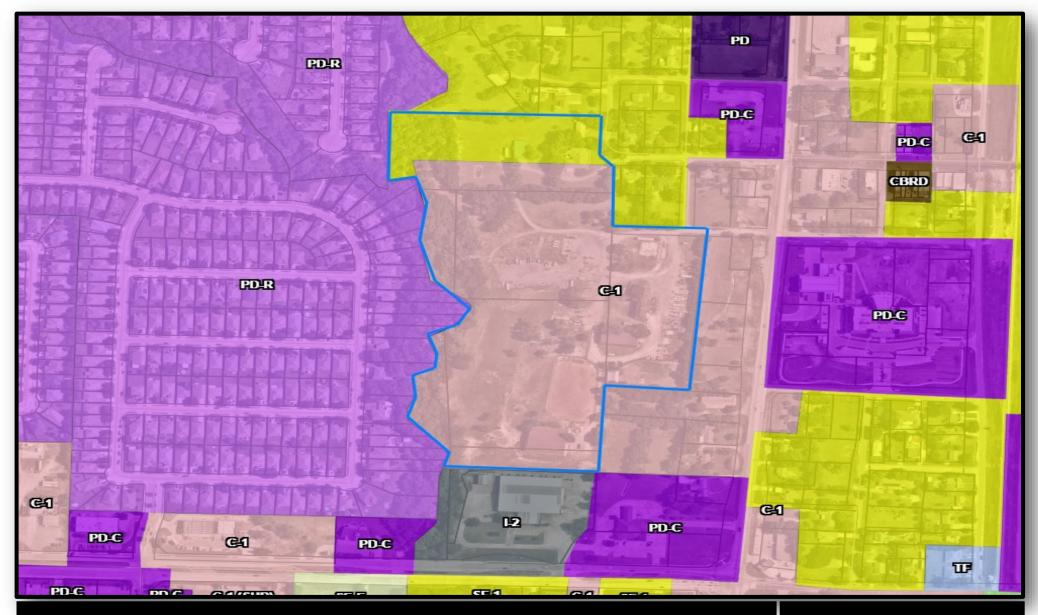
Anna, TX

75409

FLOOD PLAIN MAP



McKissick & Associates 972-562-9090 www.resmckinney.com



101 Harper Street

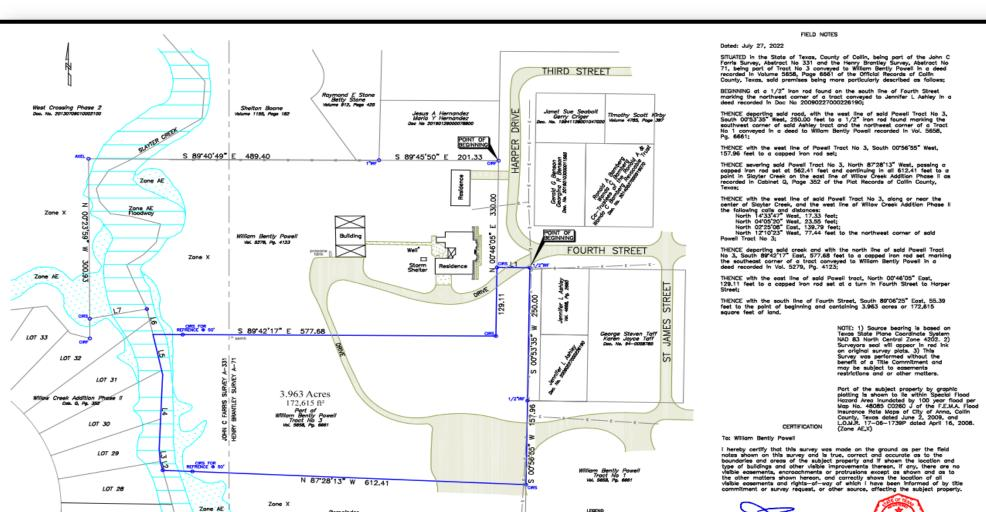
Anna, TX

75409

ZONING MAP



McKissick & Associates 972-562-9090









SCALE 1" = 100

101 Harper Street

LOT 25

Zone AE Floodway

Anna, TX

75409

= IRON ROD FOUND = CAPPED IRON ROD FOUN = CAPPED IRON ROD SET

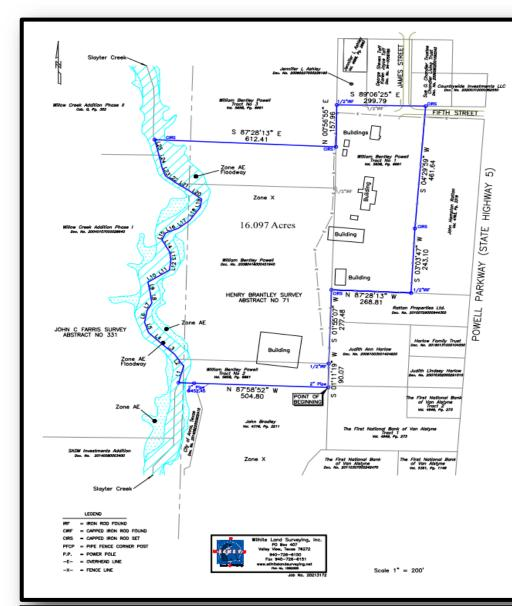
PFOP = PIPE FENCE CORNER POST
P.P. = POWER POLE
-E- = OVERHEAD LINE
-X- = FENCE LINE


Survey of 3.963 acres



McKissick & Associates

972-562-9090





Part of the subject property by graphic plotting is shown to lie within Special Flood Hazard Area Inundated by 100 year flood per Map No. 48085 CO260 J of the F.E.M.A. Flood Insurance Rate Maps of City of Anna, Collin County, Texas dated June 2, 2009, and L.O.M.R. 17–06–1738P dated April 16, 2008. (cone AE.X)

NOTE: 1) Source bearing is based on Texas Stae Plane Coordinate System NAD 83, North Central Zone 4202. 2) The survey was performed without the benefit of a title commitment and may be subject to easements restrictions and or other

CERTIFICATION

To: William Bentley Powell

I hereby certify that this survey was made on the ground as per the field notes shown on this survey and is true, correct and accurate as to the boundaries and areas of the subject property and if shown the location and type of buildings and other visible encreachments or profusions except as shown and as to the other matters shown hereon, and correctly shows the location of all visible casements and rights—of-way or which I have been informed of by title commitment or survey request, or other source, affecting the subject property.





FIELD NOTES

Dated: December 8 2021

BEGINNING at a 2" pipe found marking the southeast corner of said Powell Tract No 2 and the northeast corner of a tract conveyed to John Bradley in a deed recorded in Vol. 4318 Pa. 2211.

THENCE with the south line of said Powell Tract No 2 and the north line of said Bradey tract, North 875/5/2 West, passing a 2* pipe at 452.45 feet and continuing in all 504.80 feet to a point near the center of Slayter Creek marking the southwest corner of said Powell Tract No 2 on the east line of Willow Creek Addition Phase I as recorded in Dac. No.

THENCE with the west line of said Powell tract and the east line of said Millow Creek Addition, along or near the centerline of Slayter Creek the

									tne	center	1
				s and							
	.1			15'0						feet	
ı	2			33'5					5.28	feet	
ı	.3	No	rth	4811	3'44"	W	est	4		feet	
ı	.4	No	rth	46'4	2'25"	·w	lest	7	0.71	feet	
ı	.5			19"0			lest			feet	
- 1	.6	No	rth	1110	4.33	E	ast	4	4.77	feet	
ı	.7	No	rth				ast	- 3	2.61	feet	
ı	8	No	rth	08.00	0'10"	w	lest	- 3	8.33	feet	
ı	9	No	rth	11100	3'01"	w	lest	- 4	0.99	feet	
ı	10	No	rth	58'0	5'15"	E	ast	4	3.03	feet	
ı	.11	No	rth	57'44			ast	4	2.76	feet	
ı	12	No	rth	07'2	5'31"	E	ast	3	6.33	feet	
ı	13	No	rth	071	7'52"	W	est			feet	
ı	14	No	rth	29'2	7'39"	w	lest		3.04	feet	
ı	.15	No	rth	27'0	5'46"	E	ast	2	8.35	feet	
ı	16		rth				ast			feet	
- 1	17	No	rth	52'4	1'57"	Έ.	ast	4	8.26	feet	
	.18		rth				ast	- 6	0.47	feet	
- 1	19	No	rth	09"14	101	Ē	ast	- 3	1.85	feet	
ı	20	No	rth	53"12	2'45"	w	est		5.17	feet	
ı	21	No	rth				lest		2.56	feet	
ı	22	No	rth	53'2	1'08"	W	lest	4	2.90	feet	
ı	23	No	rth	21'0	1'11"	w	lest	2	7,85	feet	
	24	No	rth	12'4	4'18"	W	lest	- 7	1.78	feet	
- 1	25	Ma	-th-	147	* 47	-	land		. 30	foot !	۱

L25 North 1433'47" West 41.32 feet to a point marking the northwest corner of sold premises on the east line of Willow Creek Addition Phase II as recorded in Cabinet Q. Page 355:

THENCE departing said creek and severing said Powell Tract No. 3, South 8728'13" East, 512.41 feet to a capped iron rad set on the west line of said Powell Tract No. 1 and the east line of said Powell Tract No. 1;

HENCE with the west line of sold Powell Tract No 1 and the east line of aid Powell Tract No 3, North 00°55'55' East, 157.96 feet to a 1/2' iron aid Fowell Tract No 1 and the outhwest corner of a tract conveyed to Jennifer L Ashley in a deed ecorded in Doc. No. 2009027900226190:

THENCE with the North line of said Powell Tract No 1, South 89'06'25' East, passing a 1/2' inco rad found marking the southwest corner of a fract cornweyed to George Stewen and Karen Joyce Taff in a deed recorded in Doc No. 94-0058'785 at 100.00 feet and continuing in all 299.79 feet to a capped iron and set marking the northwest corner of said Powell Tract No 1

THENCE with the east line of sold Powell Tract No 1, South 04°29'59" West, passing the northwest corner of a called 3,08 acre tract conveyed to John Hampton Ratton in a deed rescorded 04, 4763, Pg. 3319 on the south side of 5th Street and continuing in all 295.08 feet to a capped iron rod set;

THENCE with the east line of soid Powell Tract No 1 and the west line of soid Rottan 3.08 acer tract along the general course of a fence, Soid Not 0.703/47 West, 243.10 feet to a 1/2" iron rod found marking the southeast corner of soid Powell Tract No 1 and the southeast corner of soid Powell Tract No 1 and the southeast corner of soid Rottan 3.08 acre tract conveyed to Matton Properties Lit. In a deed

THENCE with the south line of sold Powell Troct No 1 and the north line of sold Rotton 1.283 care tract, North 872813 "Week, 268,81 feet to a sold Rotton 1.284 care tract, North 872813" Week, 268,81 feet to a cond the northwest corner of sold Rotton 1.283 care tract, sold corner being on the east line of sold Powell 8.42 care tract and bears, South 01'55'07" West, 382,52 feet from a 1/2" iron rad found marking the northwest corner of sold Powell 8.42 care tract and the southwest corner of sold Powell fact No 3;

THENCE with the east line of said Powell 8.42 acre tract, South 01'55'07' West, 277.48 feet to a 1/2" inon rod found marking the southeast corner of said Powell 8.42 acre tract and the northeast corner of said Powell Tra

THENCE with the east line of said Powell Tract No 2, South 01"11"19" West 90.07 feet to the point of beginning and containing 16.097 acres;

101 Harper Street

Anna, TX

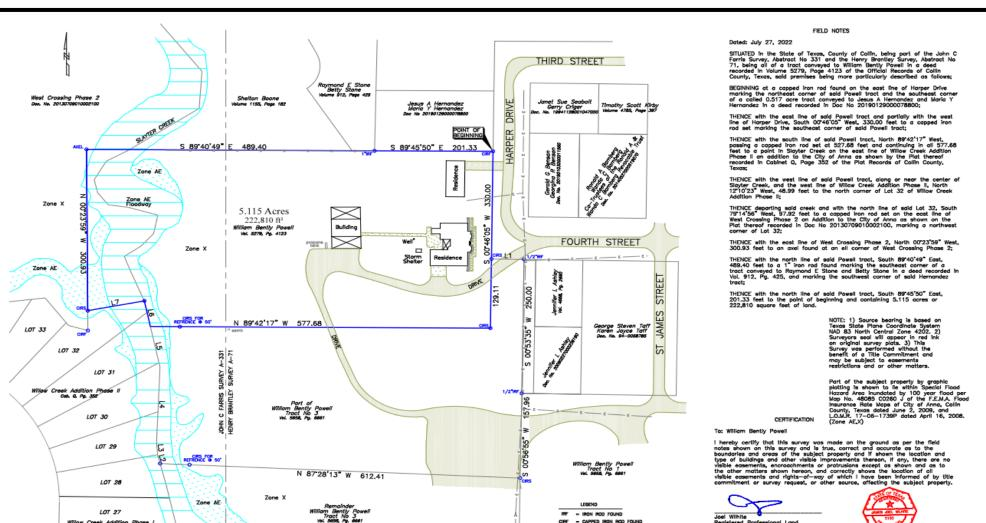
75409

Survey of 16.097 acres



McKissick & Associates

972-562-9090







101 Harper Street Anna, TX

LOT 25

75409

-E- = OVERHEAD LINE -X- = FENCE LINE

- BOUNDARY LINE

Survey of 5.115 acres



McKissick & Associates

972-562-9090

INFORMATION ABOUT BROKERAGE SER-

TYPES OF REAL ESTATE LICENSE HOLDERS:

A BROKER is responsible for all brokerage activities, including acts performed by sales agents sponsored by the broker.

A SALES AGENT must be sponsored by a broker and works with clients on behalf of the broker.

A BROKER'S MINIMUM DUTIES REQUIRED BY LAW (A client is the person or party that the broker represents):

Put the interests of the client above all others, including the broker's own interests; Inform the client of any material information about the property or transaction received by the broker;

Answer the client's questions and present any offer to or counter-offer from the client; and

Treat all parties to a real estate transaction honestly and fairly.

A LICENSE HOLDER CAN REPRESENT A PARTY IN A REAL ESTATE TRANSACTION:

AS AGENT FOR OWNER (SELLER/LANDLORD): The broker becomes the property owner's agent through an agreement with the owner, usually in a written listing to sell or property management agreement. An owner's agent must perform the broker's minimum duties above and must inform the owner of any material information about the property or transaction known by the agent, including information disclosed to the agent or subagent by the buyer or buyer's agent.

AS AGENT FOR BUYER/TENANT: The broker becomes the buyer/tenant's agent by agreeing to represent the buyer, usually through a written representation agreement. A buyer's agent must perform the broker's minimum duties above and must inform the buyer of any material information about the property or transaction known by the agent, including information disclosed to the agent by the seller or seller's agent.

AS AGENT FOR BOTH - INTERMEDIARY: To act as an intermediary between the parties the broker must first obtain the written agreement of *each party* to the transaction. The written agreement must state who will pay the broker and, in conspicuous bold or underlined print, set forth the broker's obligations as an intermediary. A broker who acts as an intermediary:

Must treat all parties to the transaction impartially and fairly;

May, with the parties' written consent, appoint a different license holder associated with the broker to each party (owner and buyer) to communicate with, provide opinions and advice to, and carry out the instructions of each party to the transaction.

Must not, unless specifically authorized in writing to do so by the party, disclose:

that the owner will accept a price less than the written asking price;

that the buyer/tenant will pay a price greater than the price submitted in a written offer: and

any confidential information or any other information that a party specifically instructs the broker in writing not to disclose, unless required to do so by law.

AS SUBAGENT: A license holder acts as a subagent when aiding a buyer in a transaction without an agreement to represent the buyer. A subagent can assist the buyer but does not represent the buyer and must place the interests of the owner first.

TO AVOID DISPUTES, ALL AGREEMENTS BETWEEN YOU AND A BROKER SHOULD BE IN WRITING AND CLEARLY ESTABLISH:

The broker's duties and responsibilities to you, and your obligations under the representation agreement.

Who will pay the broker for services provided to you, when payment will be made and how the payment will be calculated.

LICENSE HOLDER CONTACT INFORMATION: This notice is being provided for information purposes. It does not create an obligation for you to use the broker's services. Please acknowledge receipt of this notice below and retain a copy for your records.

Licensed Broker/Broker Firm Na	me or Primary Ass	umed Business	Name
License No.	Email		Phone
Designated Broker of Firm	License No.	Email	Phone
icensed Supervisor of Sales Ag	ent/Associate		
License No.	Email		Phone
Sales Agent/Associate's Name	License No.	Email	Phone
Buver, Seller, Landlord or Tenar	nt		Date

Texas Real Estate Brokers and Salespersons are licensed and regulated by the Texas Real Estate Commission (TREC). If you have a question or complaint regarding a real estate licensee, you should contact TREC at P.O. Box 12188, Austin, Texas 78711-2188 or 512-465-3960. EQUAL HOUSING OPPORTUNITY. 01A TREC No. OP



